


OS reference: 241587 E 580344 N
Eye level: 140.2 mAOD
Direction of view: 240°
Nearest turbine: 19484 m

Horizontal field of view: 90° (cylindrical projection)
Principal distance: 522 mm
Paper size: 841 x 297 mm (half A1)
Correct printed image size: 820 x 130 mm

Camera: Canon EOS 6D
Lens: Canon EF 50mm f/1.4
Camera height: 1.5 m
Date and time: 17.09.2019 06:00

Figure: TA6.2-8b
Viewpoint 14: Bruce's Stone, Glen Trool
Kilgallioch Extension
© Crown copyright, All rights reserved (2019). Licence number 0100031673



OS reference: 241587 E 580344 N
Eye level: 140.2 mAOD
Direction of view: 240°
Nearest turbine: 19484 m

Horizontal field of view: 53.5° (planar projection)

Principal distance: 812.5 mm


Paper size: 841 x 297 mm (half A1)

Correct printed image size: 820 x 260 mm

Camera: Canon EOS 6D
Lens: Canon EF 50mm f/1.4
Camera height: 1.5 m
Date and time: 17.09.2019 06:00

Note: Red numbering and markers indicate lit turbines.

Figure: TA6.2-8c
Viewpoint 14: Bruce's Stone, Glen Trool
Kilgallioch Extension
© Crown copyright, All rights reserved (2019). Licence number 0100031673




OS reference: 241587 E 580344 N **Eye level:** 140.2 mAOD Direction of view: 240° Nearest turbine: 19484 m

Horizontal field of view: 53.5° (planar projection)
Principal distance: 812.5 mm Paper size: Correct printed image size: 820 x 260 mm

Camera: Canon EOS 6D
Lens: Canon EF 50mm f/1.4
Camera height: 1.5 m 812.5 mm 841 x 297 mm (half A1) **Date and time:** 17.09.2019 06:00

Figure: TA6.2-8d Viewpoint 14: Bruce's Stone, Glen Trool **Kilgallioch Extension**© Crown copyright, All rights reserved (2019). Licence number 0100031673



OS reference: 241587 E 580344 N
Eye level: 140.2 mAOD
Direction of view: 240°
Nearest turbine: 19484 m

Horizontal field of view: 53.5° (planar projection)
Principal distance: 812.5 mm Paper size:

Correct printed image size: 820 x 260 mm

812.5 mm 841 x 297 mm (half A1)

Camera: Canon EOS 6D
Lens: Canon EF 50mm f/1.4
Camera height: 1.5 m **Date and time:** 17.09.2019 06:00

Figure: TA6.2-8e Viewpoint 14: Bruce's Stone, Glen Trool **Kilgallioch Extension**© Crown copyright, All rights reserved (2019). Licence number 0100031673