

254.6 mm

© Crown Copyright 2019. All rights reserved.

Ordnance Survey Licence 0100031673.

Contains public sector information licensed under the terms of the

Open Government Licence v.3.0.

420 x 297 mm (A3)

Drawing produced by

Optimised Environments Ltd.

Arecleoch Windfarm Extension – EIAR Drg No

Dark Sky Park VP Cumulative Wirelines

Technical Appendix 7.3 - Figure 7

191303-TA7.3-7

10/06/19

TA7.3-7

Date

Figure

Principal distance:

Paper size:

Paper

size A3

Viewpoint 2

Clatteringshaws Visitor Centre

SCOTTISHPOWER

RENEWABLES

Eye level:

10/06/19

Rev Date

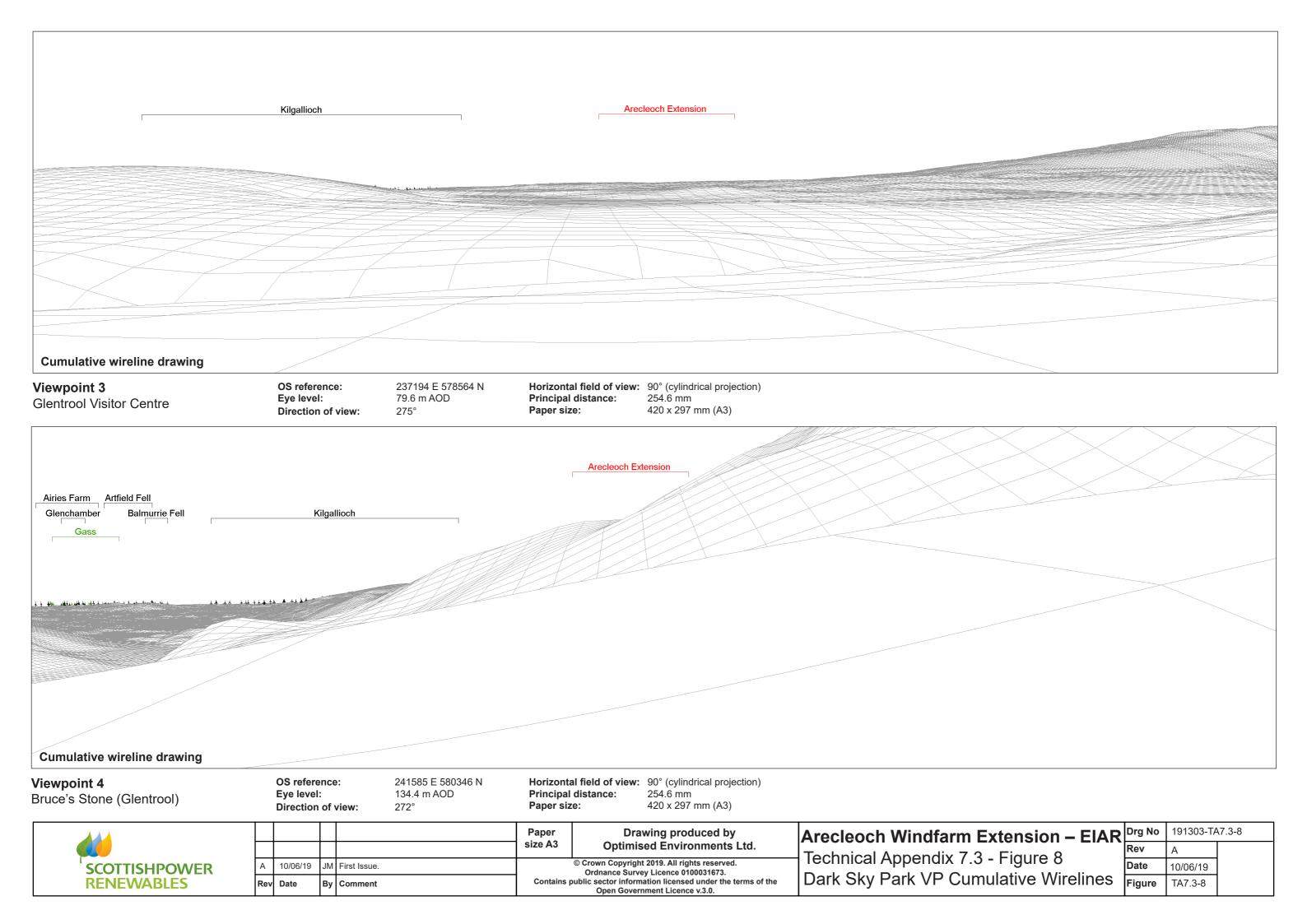
Direction of view:


JM First Issue.

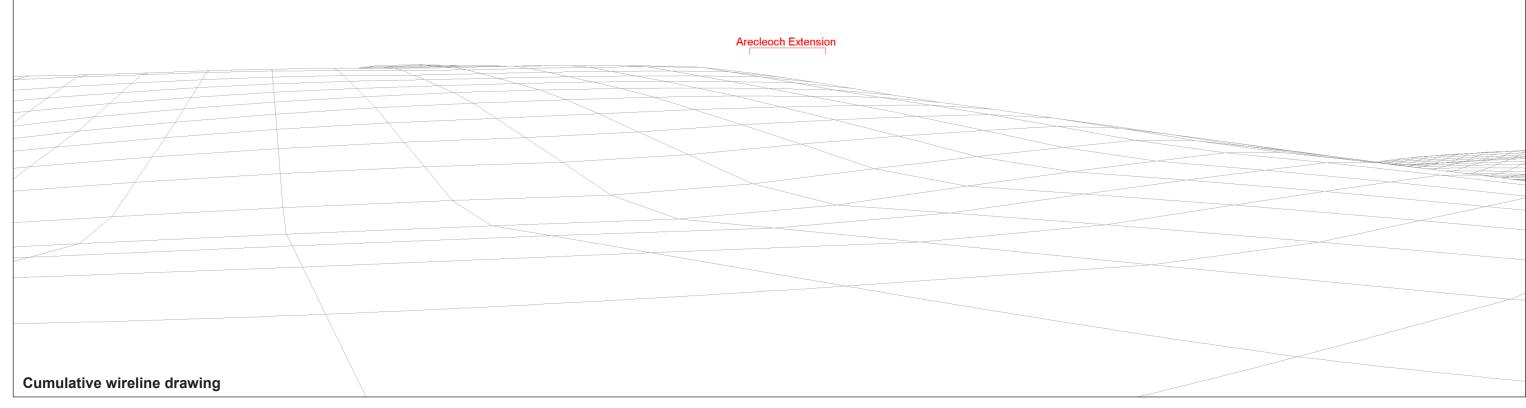
By Comment

185.2 m AOD

275°







Viewpoint 6 Kirroughtree Visitor Centre

OS reference: Eye level: Direction of view: 245126 E 564749 N 19.3 m AOD 300°

Horizontal field of view: 90° (cylindrical projection) Principal distance: Paper size:

Paper

size A3

254.6 mm 420 x 297 mm (A3)

SCOTTISHPOWER RENEWABLES

10/06/19 JM First Issue. Rev Date By Comment

Drawing produced by Optimised Environments Ltd. © Crown Copyright 2019. All rights reserved.

Ordnance Survey Licence 0100031673.

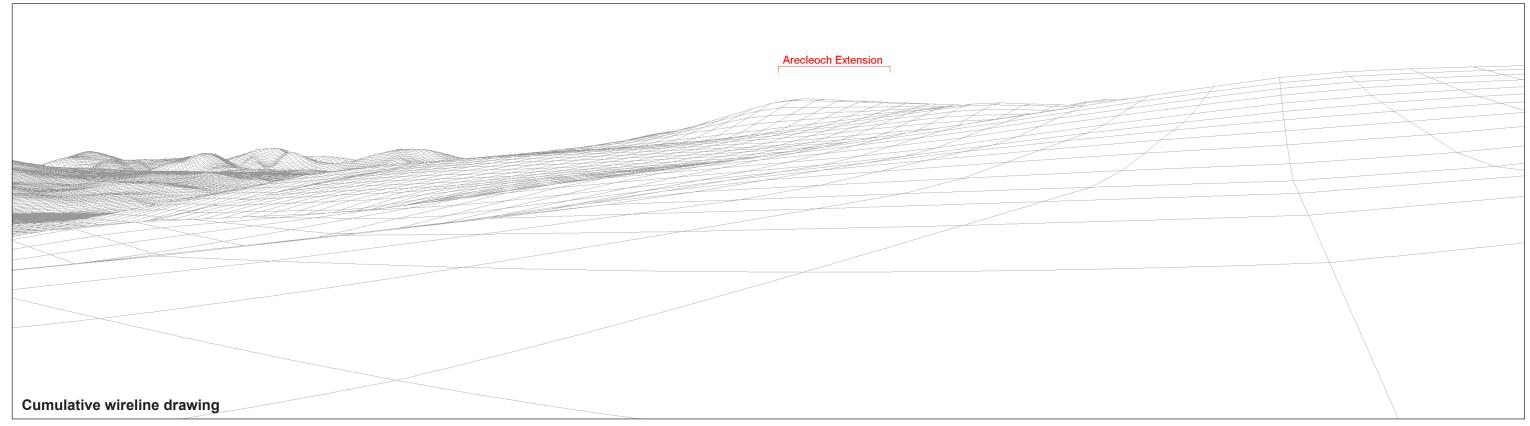
Contains public sector information licensed under the terms of the

Open Government Licence v.3.0.

Arecleoch Windfarm Extension – EIAR		191303-TA7.3-9	
Technical Appendix 7.3 - Figure 9	Rev	Α	
	Date	10/06/19	
	Figure	TA7.3-9	

Arecleoch Extension **Cumulative wireline drawing** OS reference: 241775 E 596279 N Viewpoint 7 Horizontal field of view: 90° (cylindrical projection) Eye level: 339.1 m AOD Principal distance: 254.6 mm Loch Braden Direction of view: 235° Paper size:

420 x 297 mm (A3)



Viewpoint 8 Loch Doon south end

OS reference: Eye level: Direction of view:

248377 E 594969 N 217.9 m AOD 240°

Horizontal field of view: 90° (cylindrical projection) Principal distance: 254.6 mm Paper size: 420 x 297 mm (A3)

Paper

size A3

SCOTTISHPOWER RENEWABLES

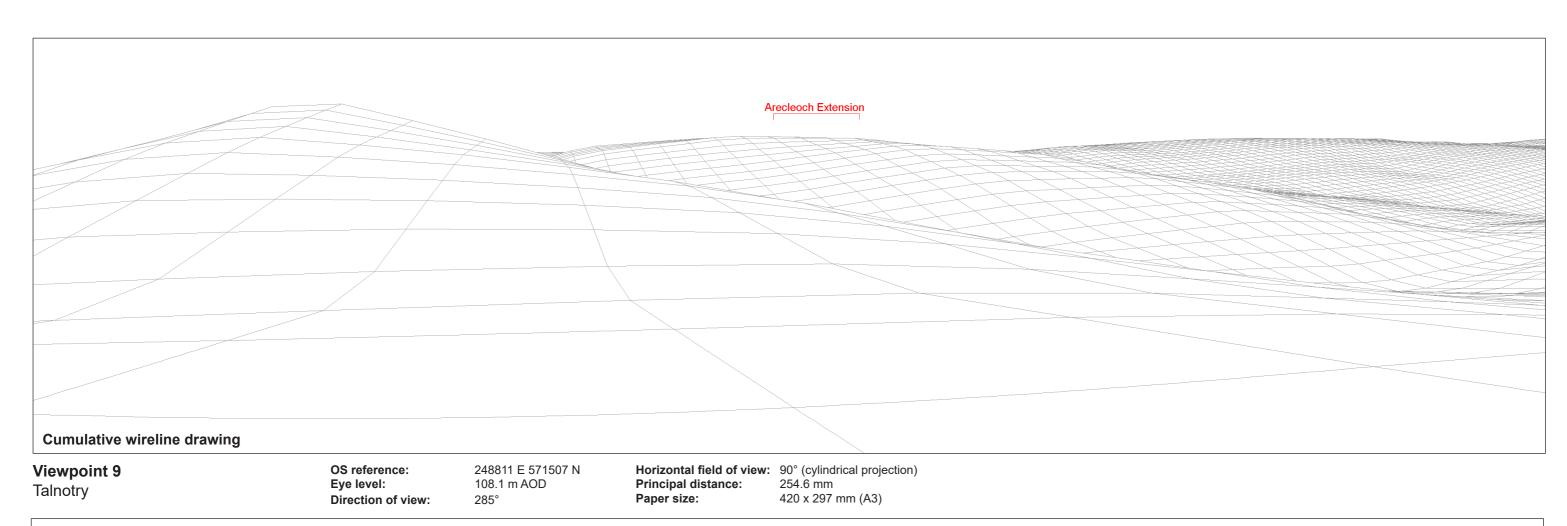
10/06/19 JM First Issue. Rev Date By Comment

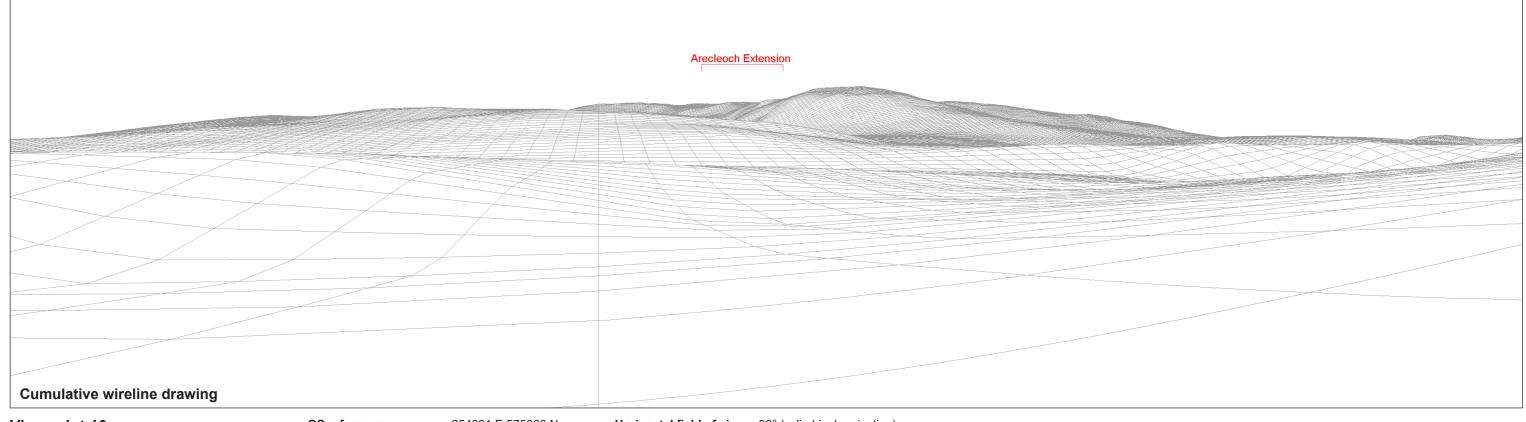
Drawing produced by Optimised Environments Ltd.

Open Government Licence v.3.0.

Technical Appendix 7.3 - Figure 10 © Crown Copyright 2019. All rights reserved. Ordnance Survey Licence 0100031673. Dark Sky Park VP Cumulative Wirelines Contains public sector information licensed under the terms of the

Arecleoch Windfarm Extension – EIAR		191303-TA7.3-10	
Technical Appendix 7.3 - Figure 10	Rev	Α	
	Date	10/06/19	
	Figure	TA7.3-10	





Viewpoint 10 Raiders road west end

OS reference: Eye level: Direction of view: 254831 E 575060 N 154.5 m AOD 280°

Principal distance: Paper size: 420 x 297 mm (A3)

Horizontal field of view: 90° (cylindrical projection) 254.6 mm

SCOTTISHPOWER RENEWABLES

10/06/19 JM First Issue. Rev Date By Comment

Paper

size A3

Drawing produced by Optimised Environments Ltd.

© Crown Copyright 2019. All rights reserved.

Ordnance Survey Licence 0100031673.

Contains public sector information licensed under the terms of the

Open Government Licence v.3.0.

Arecleoch Windfarm Extension - EIA Technical Appendix 7.3 - Figure 11 Dark Sky Park VP Cumulative Wirelines

Drg No	191303-TA7.3-11		
Rev	Α		
Date	10/06/19		
Figure	TA7.3-11		
	Rev Date	Rev A Date 10/06/19	